NM Game Commission Certification of Non-Navigable Waters Aug. 5, 2021



Maps and Information Regarding DGF's Non-Navigable Waters Certifications:

To supplement the comments and photographs submitted by the New Mexico Paddlers Coalition to the New Mexico Game and Fish Commission on 5 pending Non-Navigable Waters applications, dated June 4, 2021, the following table and maps are included to illustrate the impacts to river recreational resources across the state.

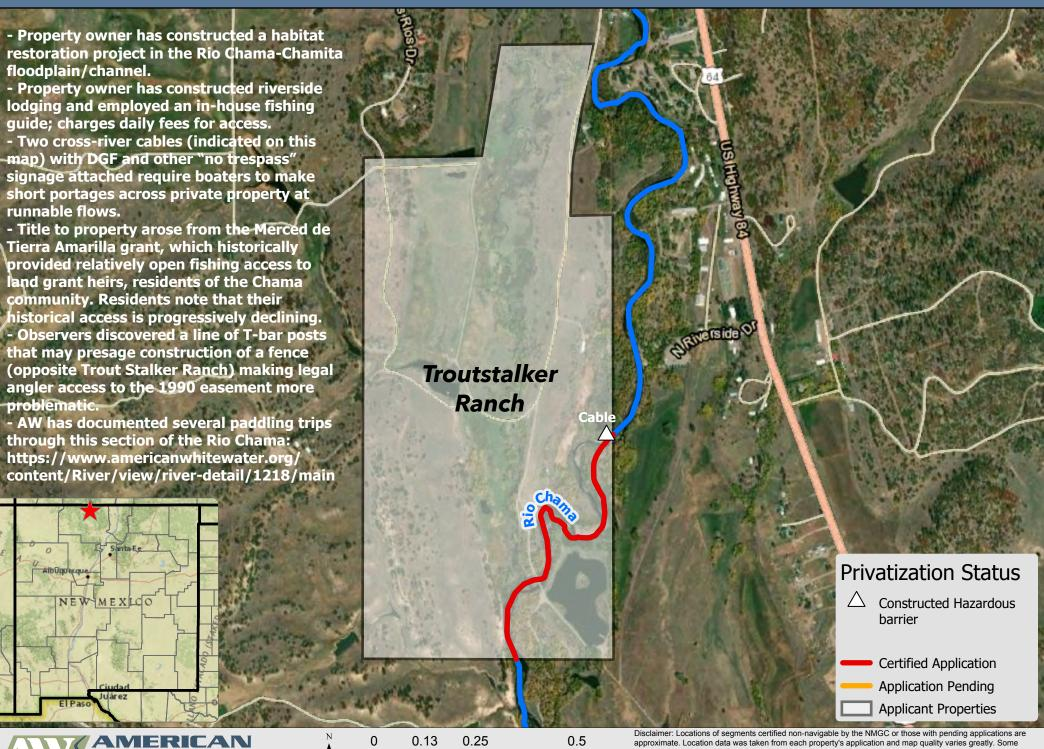
- 1. Map of the state of New Mexico (previous page) indicating the location of certified and pending non-navigable waters applications
- 2. Table 1. River & property information for non-navigability certification applications submitted to NM Game Commission as of 7/9/2021. Not all applications are included in this table.
- 3. Maps of certified and pending non-navigable water properties on reaches of rivers that contain recreational resources.* Those properties include:
 - Troutstalker Ranch (certified)
 - Rio Dulce Ranch (certified)
 - Mimbres River Ranch (certified)
 - Monticello Box Ranch (certified)
 - Rio Penasco Ranch (certified)
 - Rancho Del Oso Pardo (pending)
 - River Bend Ranch (pending)
 - Canones Creek Ranch (pending)
 - Fenn Farms Ranch (pending)

^{*}The map quality of many applications was poor and the maps included herein are best approximations based on visible landmarks. The Three Rivers Ranch pending application is not included as the map was completely illegible. This alone should disqualify the Three Rivers Ranch application.

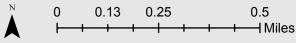
Table 1. River & property information for non-navigability certification applications submitted to NM Game Commission as of 7/9/2021. Not all applications are included in this table.

River	Privatized River Miles	"	In 1983 State Parks Whitewater Guidebook	Affected Recreationists	Property Name	Owner	Property Acres	Status
Rio Chama	0.7	Chama to Los Ojos (95 Bridge) - 12.7 mi	Page 17	Paddling and Angling	Troutstalker Ranch	Chama Troutstalkers, LLC	332.6	Certified Non-Navigable
Pecos River	0.2	Cowles to Pecos - 13.3 mi	Page 40	Paddling and Angling	Rio Dulce Ranch	The Kenneth A. Hersh Qualified Residence Trust and The Julie K. Hersh Qualified Residence Trust	28.1	Certified Non-Navigable
Mimbres River	2.3		No		Mimbres River Ranch	Z&T Cattle Company, LLC	870.5	Certified Non-Navigable
Alamosa Creek	3.3		No		Monticello Box Ranch	Z&T Cattle Company, LLC	2193.8	Certified Non-Navigable
Rio Penasco	4.6		No		Rio Penasco Ranch	Z&T Cattle Company, LLC	1252.8	Certified Non-Navigable
Rio Chama	3.7	Archuleta Creek to Chama River Park (includes section from Wolf Creek 6.7 mi)	Page 16		Rancho Del Oso Pardo	Rancho del Oso Pardo, Inc.	2128.7	Application Pending
Pecos River	0.8	Cowles to Pecos - 13.3 mi	Page 40	Paddling and Angling	River Bend Ranch	River Bend Ranch, LLC	236.5	Application Pending
Rio Chama	0.5	Chama to Los Ojos - 12.7 mi	Page 17	Paddling and Angling	Canones Creek Ranch	Chama III, LLC	231.0	Application Pending
Berrendo Creek	1.1		No	Impounded water paddle/ Angling	Fenn Farms Ranch	Fenn Farms Ranch	509.0	Application Pending

NM Game Commission Certification of Non-Navigable Waters - Troutstalker Ranch

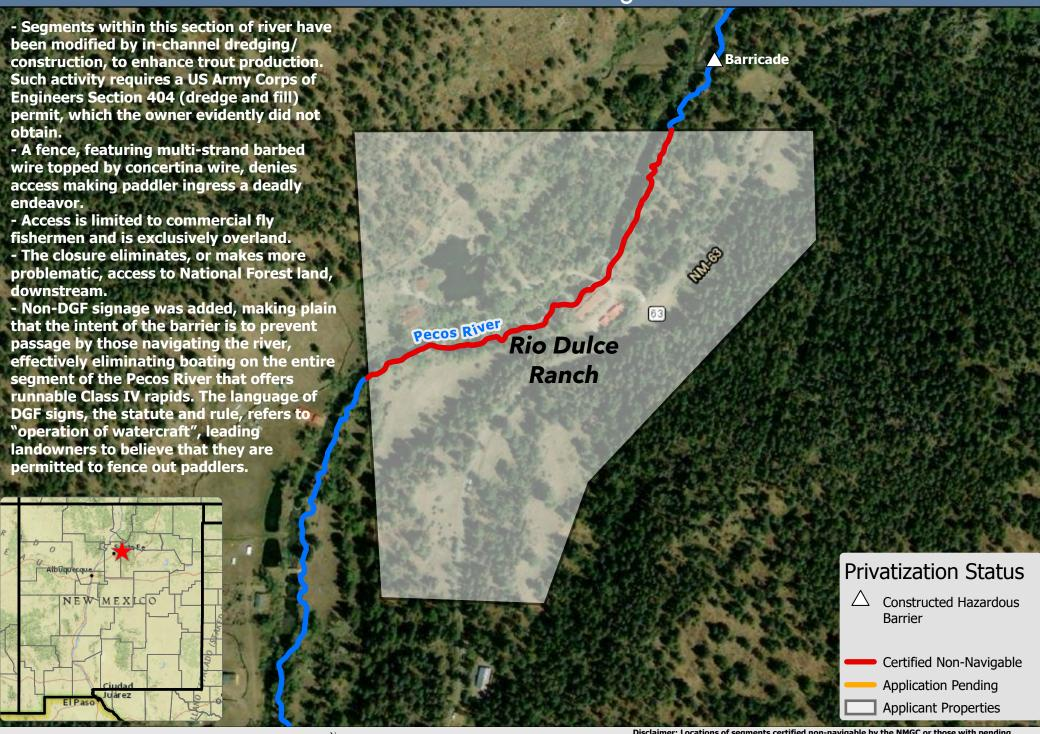




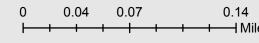


Disclaimer: Locations of segments certified non-navigable by the NMGC or those with pending applications are approximate. Location data was taken from each property's application and map quality varies greatly. Some applications failed to meet the statutory requirement to provide "a map of sufficient size and detail to allow the identification of potential access points to water and access roads to be located by someone unfamiliar with the control of t

NM Game Commission Certification of Non-Navigable Waters - Rio Dulce Ranch

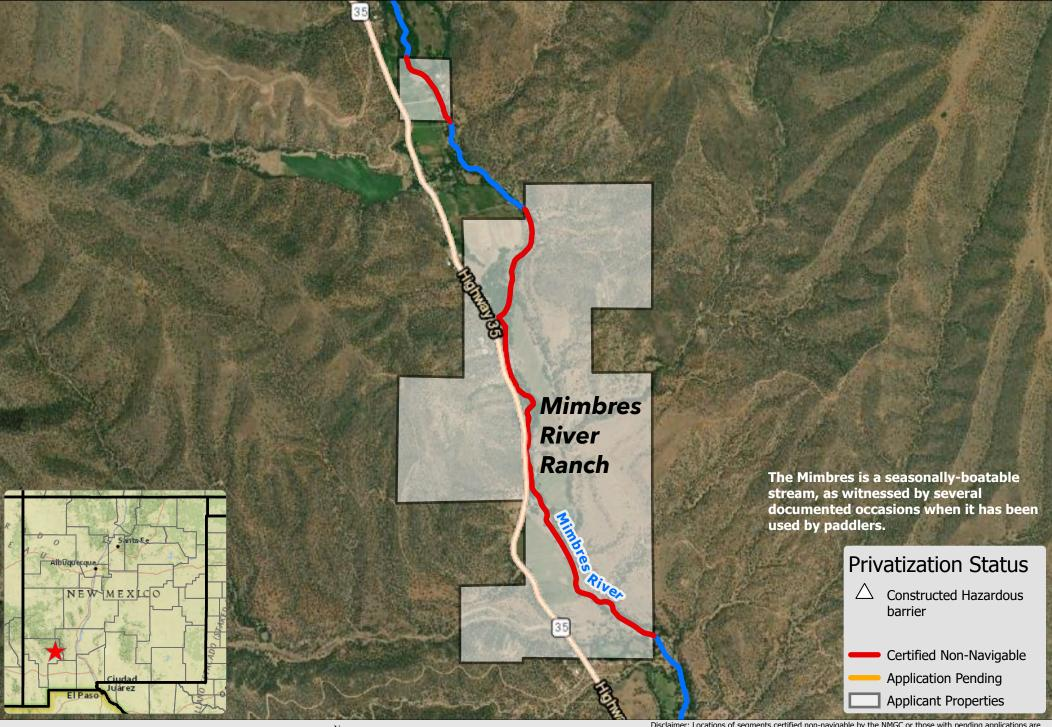







Disclaimer: Locations of segments certified non-navigable by the NMGC or those with pending applications are approximate. Location data was taken from each property's application and map quality varies greatly. Some applications failed to meet the statutory requirement to provide "a map of sufficient size and detail to allow the identification of potential access points to water and access roads to be located by someone unfamiliar with the area."

NM Game Commission Certification of Non-Navigable Waters - Mimbres River

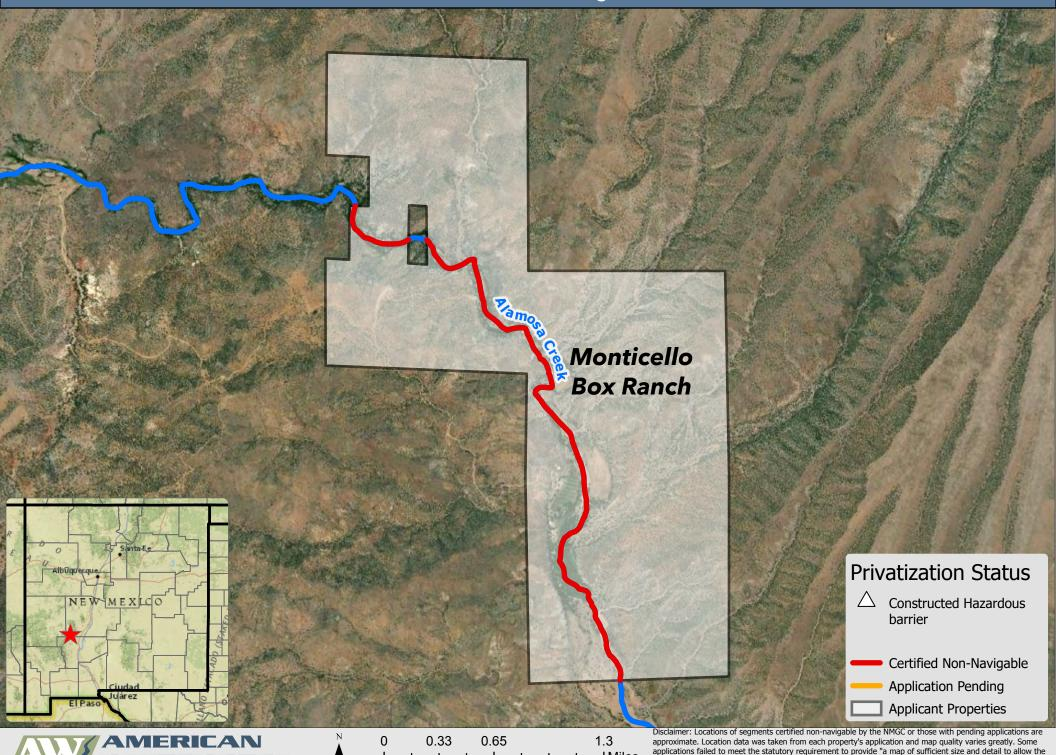






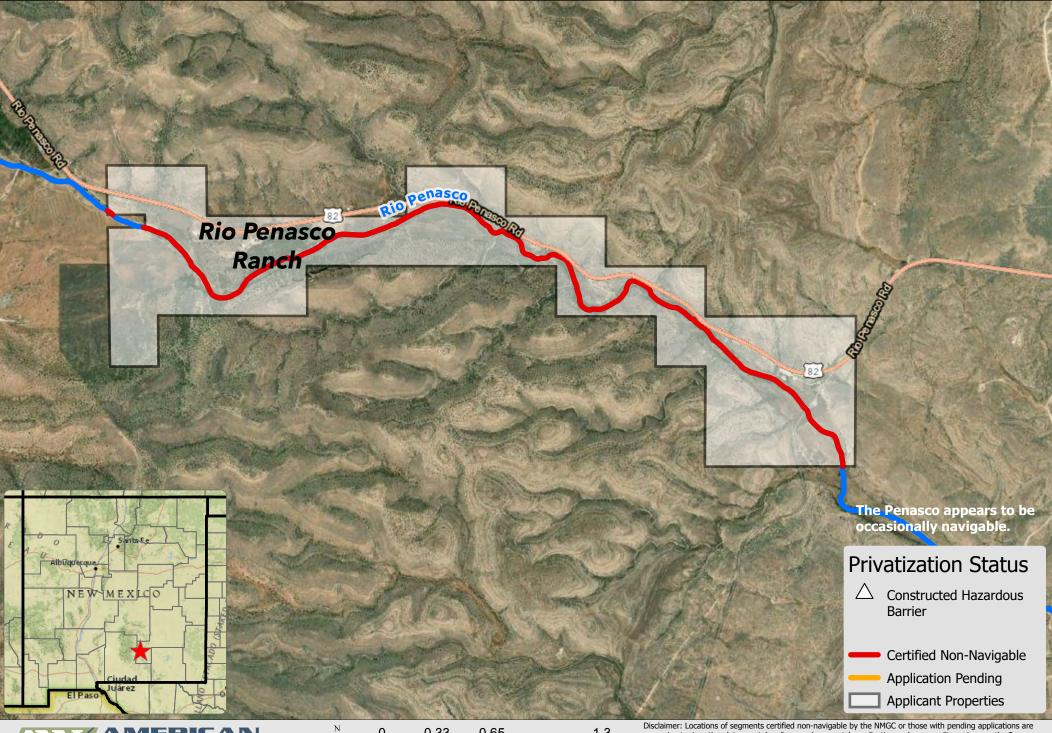
Disclaimer: Locations of segments certified non-navigable by the NMGC or those with pending applications are approximate. Location data was taken from each property's application and map quality varies greatly. Some applications failed to meet the statutory requirement to provide "a map of sufficient size and detail to allow the identification of potential access points to water and access roads to be located by someone unfamiliar with the area."

NM Game Commission Certification of Non-Navigable Waters - Monticello Box Ranch




identification of potential access points to water and access roads to be located by someone unfamiliar with the

NM Game Commission Certification of Non-Navigable Waters - Rio Penasco Ranch

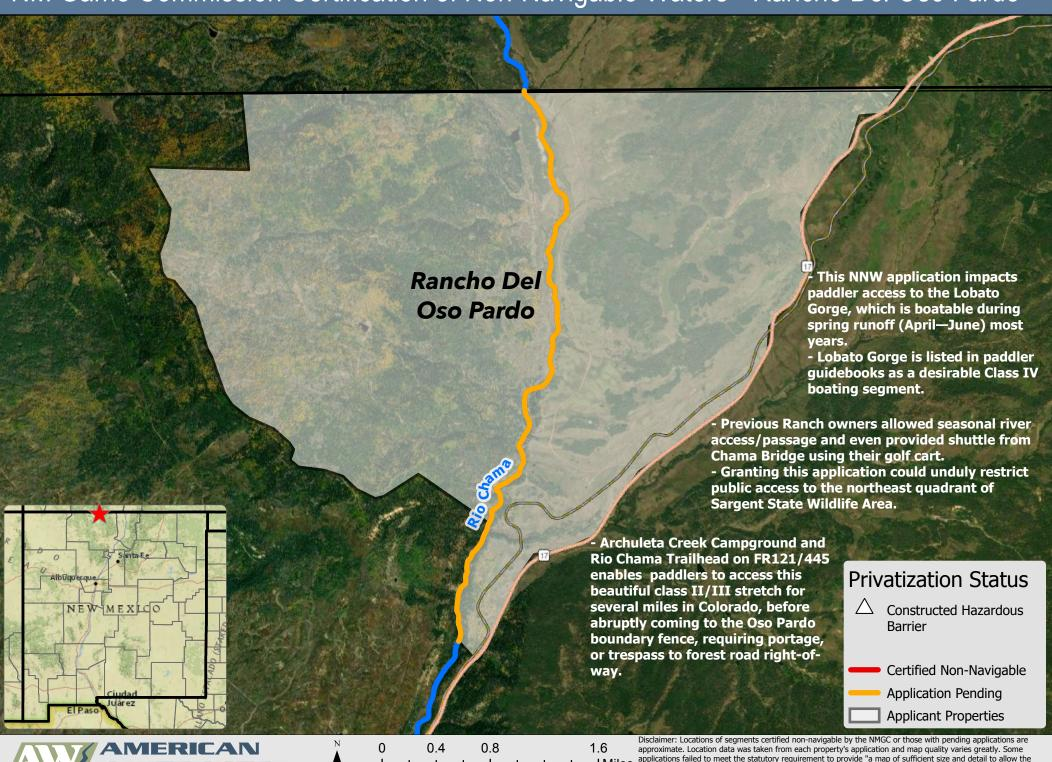







Disclaimer: Locations of segments certified non-navigable by the NMGC or those with pending applications are approximate. Location data was taken from each property's application and map quality varies greatly. Some applications failed to meet the statutory requirement to provide "a map of sufficient size and detail to allow the identification of potential access points to water and access roads to be located by someone unfamiliar with the

NM Game Commission Certification of Non-Navigable Waters - Rancho Del Oso Pardo







identification of potential access points to water and access roads to be located by someone unfamiliar with the

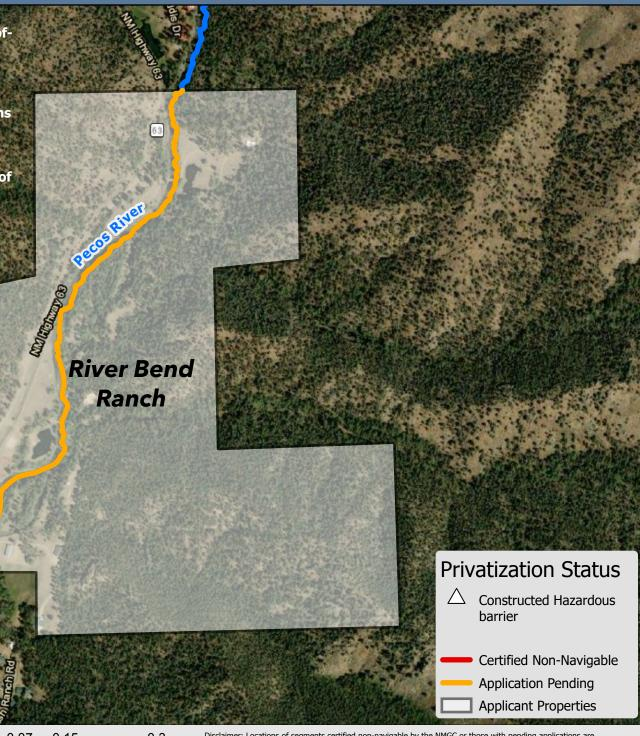
NM Game Commission Certification of Non-Navigable Waters - River Bend Ranch - According to its color prospectus River Bend Ranch " has the potential for the discriminate owner looking for a one-of-

According to its color prospectus River Bend Ranch " has
the potential for the discriminate owner looking for a one-ofa-kind home and retreat or the investor/entrepreneur
desiring a spectacular long-term potential development
property".
 The prospectus makes plain that the dominant agenda of


 The prospectus makes plain that the dominant agenda of NNW certification is the privatization of New Mexico streams like the Pecos River, which are not only desirable locations for public recreation, but also possess monetary value as private resorts.

- To the degree that NNW Certification increases the value of these real estate properties, Game Commission's issuing of certificates can be seen as a grant of monetary value to private persons, which may be illegal under the antidonation clause of the NM Constitution.

- The prospect of another exclosure fence on this property would further fragment the boatable water on the Pecos River between Cowles and Village of Pecos.

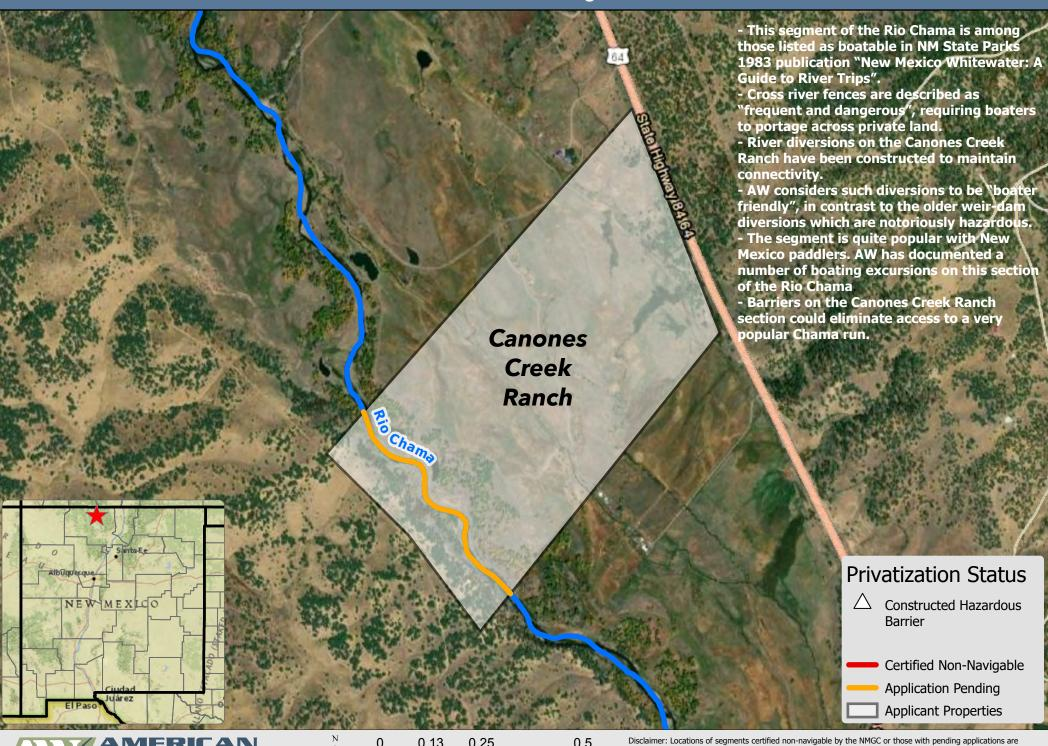




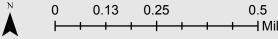


Disclaimer: Locations of segments certified non-navigable by the NMGC or those with pending applications are approximate. Location data was taken from each property's application and map quality varies greatly. Some applications failed to meet the statutory requirement to provide "a map of sufficient size and detail to allow the identification of potential access points to water and access roads to be located by someone unfamiliar with the area."

NM Game Commission Certification of Non-Navigable Waters - Canones Creek Ranch

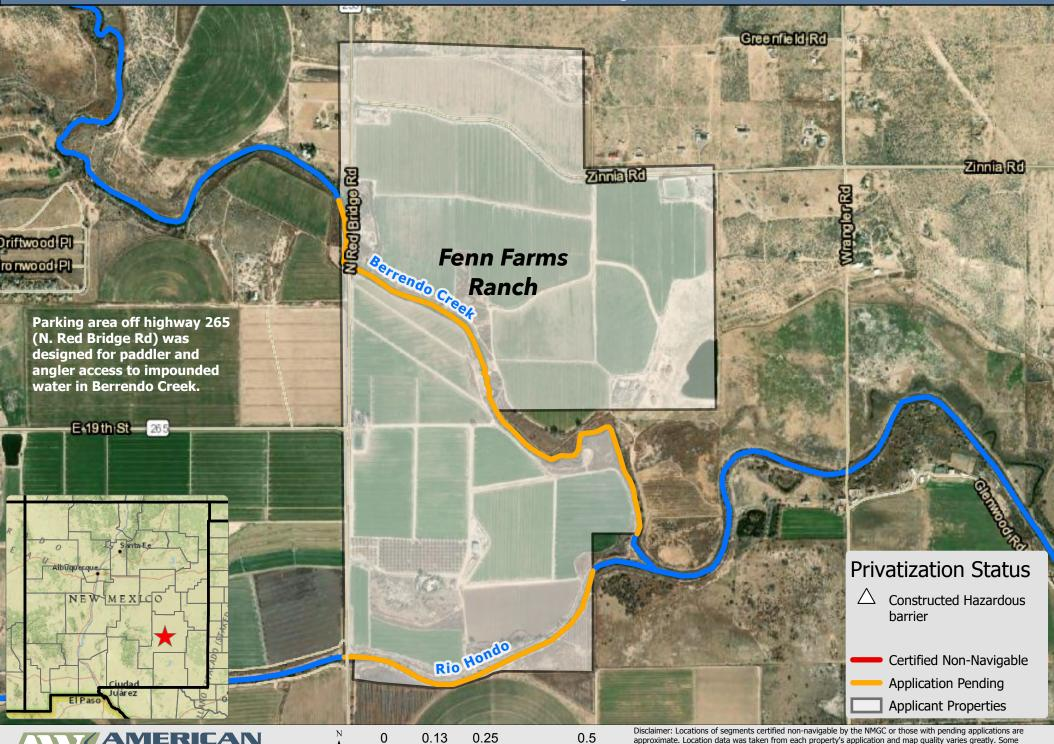






Disclaimer: Locations of segments certified non-navigable by the NMGC or those with pending applications are approximate. Location data was taken from each property's application and map quality varies greatly. Some is applications failed to meet the statutory requirement to provide "a map of sufficient size and detail to allow the identification of potential access points to water and access roads to be located by someone unfamiliar with the area

NM Game Commission Certification of Non-Navigable Waters - Fenn Farms Ranch



applications failed to meet the statutory requirement to provide "a map of sufficient size and detail to allow the identification of potential access points to water and access roads to be located by someone unfamiliar with the